Volume XXVII • Issue #1

Newsletter of the Balsam Lake Protection & Rehabilitation District

Summer 2021

2021 East Balsam Alum Treatment

In June of 2020 the first application of alum was applied to the East Balsam basin. HAB Aquatics applied alum to 300 acres of East Balsam over a six day period in mid June, 2020. All reports indicate the treatment was very successful.

There will be a presentation at the annual meeting on July 17, 2021, by John Holtz from HAB Aquatics to discuss the results and overall impact the alum treatment has had on phosphorus levels, water clarity and chlorophyll levels in East Balsam Lake.

In 2020 the phosphorous, chlorophyll, algae and water clarity improved approximately 60 percent on average relative to 2019.

The second treatment would take place in June 2022 and would cost \$385,532.00 which is approximate to the original forecast. Including monitoring costs, the total project cost for the alum treatment will be \$403,400.00 compared to our original forecast of \$420,000.00.

HAB Aquatics again would be the designated supplier of the alum treatment and will apply approximately 165,000 gallons of alum, representing 38 tanker trucks over an approximate seven day time frame.

At the BLRPD annual meeting on July 17 there will be a vote on the second proposed alum treatment, currently scheduled to be applied in summer, 2022. In the event the vote is passed to proceed with the second alum treatment, the BLPRD board will work closely with Harmony Environmental and Wisconsin DNR to secure the available grant and necessary permits to complete phase two of the alum treatment. •



In this issue.

PAGE 2 Chairman's letter

PAGE 3 **Water Safety Patrol**

PAGE 4 APM/AIS **Update**

PAGE 5 **East Balsam CLP Harvesting Update**

PAGE 7 **Annual Meeting Agenda**

PAGE 8 **Budget Overview**

PAGE 9 Watch for **Purple Loosestrife**

Page 10 2020 Meeting **Minutes**

Page 12 **Clean Boats Clean** Waters

HAB Aquatic Systems applies alum to East Balsam.

CHAIRMAN'S LETTER

Summer 2021

This spring has been an active one for our District commissioners, employees, volunteers, partners and consultants. Thank you to my fellow commissioners, employees, APM plan volunteers, consultants and partners for their time and talents in making our numerous initiatives a reality.

East Balsam Water Quality/Alum

The improvement of the East Balsam water quality as documented by our fall 2020 monitoring survey has positioned the district to pursue the second alum treatment scheduled for 2022, given a successful vote at our 2021 annual meeting. Please attend as your vote, for or against, is important for this water quality program. More information follows in this publication courtesy of Commissioner Wilhoit.

APM Plan / Harvesting / Herbicide

The district gathered several volunteers from our lakeshore owners, as well as commissioners, to update our Aquatic Plant Management Plan in April and May. Harmony Environmental guided us through the review and updating which will be presented at the annual meeting for our members approval. Implementation plans are in place for Curly leaf pondweed and navigation harvesting under the leadership of Commissioner Preble.

Water Runoff / Healthy Lakes

Healthy Lakes native plantings, rain gardens and diversion projects will continue to be partially funded through the District and DNR grant funding in 2021. We received an extension for our unused DNR grant funds that will allow for 75 percent funding up to \$1,000 for approximately ten projects on a first come, first served basis. Please contact Tom Kelly at 612-508-0879 if you have interest in reducing water runoff via a Healthy Lakes project.

Water Safety Patrol

The district will be affording water safety patrol services in 2021 as the Village of Balsam Lake Police Department withdrew from providing these services. Rod Preble, lead commissioner for the water safety patrol has brought together multiple factions to make this possible in the 2021 season. The Balsam Lake Home Owners Association (BLHA) will continue their major role as financial and public support of the water safety patrol. We welcome their expanded partnership with the district.

Clean Boats Clean Waters (CBCW)

It was an early 2021 opening for CBCW given the early ice-out. Commissioner Mork along with his team lead Terry Morton has assembled and equipped a

Contact us

Please contact the commissioners with any questions, comments or concerns you have. Commissioners meet on the third Saturday of the month, starting at 8:30 a.m. at Polk County Business Center, lower level conference room. You are welcome to attend the meetings.

Unity High School						
July 17 Annual Meeting	October 16	December 18				
June19	September 18	November 20				
2021 Meeting Schedule						

team of landing monitors whose objectives is to limit the introduction of aquatic invasive species to our lake.

Finances and 2022 Budget

Commissioner Schneider has led a significant initiative in developing our financial reporting, bill pay, payroll, risk management, compliance and budgeting.

Long Range Plan

The district is entering a phase of updating our long range plan. I would encourage our members to review the current long range plan posted on our web page, blprd.com. There is a wealth of information developed by the District over the years that have led to many of the initiatives mentioned above. Commissioner Ulbrich will lead our planning effort and will be working with Harmony Environmental, volunteers and the board in developing and presenting to our members this footprint of the District's future efforts.

Annual Meeting

Planning for the annual meeting is under way via the leadership of Commissioner Mariana. This includes public notices, voting materials, Dockside content, resolutions and the greatly appreciated assistance from the Unity School District with the venue. Mark you calendars for Saturday, July 17th at 8:30 a.m., Performing Art Center at Unity Schools.

THANK YOU for your participation and enjoy the summer lake season. - Tom Kelly

Balsam Lake Protection & Rehabilitation District Commissioners

Tom Kelly, Chairman

1849 Orchard Hill Mendota Heights MN 55118 612-508-0879 Email: tkelly56@comcast.net Term Expires 2022

Bill Mork, Vice Chairman

680 Alvarado Plymouth, MN 55447 612-599-8678 Email: bmork1@aol.com Term Expires 2023

Dave Mariani, Secretary

1875 Pine Island Park Street Balsam Lake, WI 54810 Home: 651-492-3313 Email: dmmaria@msn.com (Appointed by Polk County)

Gary Schneider, Treasurer

601 Idlewild St #101 Balsam Lake Wi 54810 612-210-3948 Email: Cheeser13@live.com (Appointed by the Village of Balsam Lake)

Dave Ulbrich

1342 185th Avenue Balsam Lake, WI 612-819-8361 Email: daleulbrich@yahoo.com Term Expires 2021

Andy Wilhoit

2249 Fieldstone Drive Mendota Heights MN 55120 651-402-5003 E-mail: Andy@Wilhoit.org Term Expires 2021

Rod Preble

815 Park Drive Balsam Lake, WI 54810 715-497-8913 Email: rod.preble@outlook.com Term Expires 2023

www.blprd.com


Water Safety Patrol is Back

By the time of this publication, you may have already noticed the Balsam Lake Water Safety Patrol boat is back on the water, this time under the Balsam Lake Protection & Rehabilitation District's law enforcement agency authority, with Chief Tommy Thompson at the helm.

After two years without a water safety patrol, let me give you a little background on how we got to where we are at today.

At their November 2020 meeting, the Balsam Lake-Centuria Police Department Joint Board of Commissioners, announced that due to lack of "man power," they could no longer participate with the Balsam Lake Homeowners Association in patrolling Balsam Lake, therefore ending the boat patrol program that has been in place since 1987.

With no other law enforcement agency to partner with, BLHA asked the District to partner with them to create a new program with the same financial support they provided the Village of Balsam Lake's Police Department.



Chief Tommy Thompson, BLPRD water safety patrol.

BLPRD agreed to take it under consideration and investigated all options, as well as our authority to do so. The District contacted the Polk County Sheriff's Department, and the DNR, and both responded saying they could not commit to any additional hours to patrol Balsam Lake.

With that in mind, the lack of patrol for the last two years, and the increased boat traffic on the lake, the BLPRD Board of Commissioners decided it was in the best interest of lake residents and visitors' safety and enjoyment of the lake to re-establish a water safety patrol in partnership with BLHA.

Wisconsin Statutes Sections 30.77(3)(am)1 authorizes public inland lake protection and rehabilitation districts to adopt and enforce ordinances consistent with state law regulating the use, equipment and operation of boats within their boundaries.

The District's Board of Commissioners adopted a resolution authorizing establishment of a water safety patrol to be operated by certified law enforcement officers of the District. All necessary paperwork was filed with the Wisconsin Department of Justice as well as the Wisconsin DNR. Resolutions were passed by the Village of Balsam Lake and the majority of the Townships, authorizing the District to adopt and enforce boating ordinances on Balsam Lake.

BLPRD is now recognized by the Wisconsin Department of Justice as a law enforcement agency, and the officer on patrol has the authority of a sheriff to enforce boating laws of the State of Wisconsin.

BLPRD Ordinance 2021-01 was drafted, reviewed and approved by the DNR. Notice of a public hearing as well as the Ordinance was duly published in the Inter-County Leader newspaper and distributed to the Village of Balsam Lake, as well as the four Townships, giving notice the meeting would be held during the District's regularly scheduled meeting on Saturday, May 15th. The Ordinance passed.

Ordinance 2021-01 is substantially similar to the Village of Balsam Lake's ordinance in force since 1987 with the same slow no wake zones, and of course, the state boating regulations.

An important element to getting the water safety patrol back up and running smoothly was the availability of Chief Tommy Thompson. When BLPRD reached out to Tommy, he said he would be honored to come back to lead and work the Balsam Lake water safety patrol. He said he always enjoyed meeting people who have homes on the lake as well as our many visitors. Tommy said his focus when patrolling will be boating safety and education with the goal of providing everyone a safe and enjoyable time on the water.

Please welcome Chief Tommy Thompson when you see him on patrol and give him a wave.

-Rod Preble

Boater safety course

Anyone born on or after January 1, 1989 must pass a boater safety class to operate a motor boat in Wisconsin and carry a boater education card.

The Boating Safety course is offered online. Go to boat-ed.com/wisconsin to access the course materials and take the test.

APM/AIS Update

n early April of this year, an advisory committee of lake property owners and BLPRD commissioners was recruited to update our five-year Aquatic Plant Management/Aquatic Invasive Species Plan.*

Our last APM/AIS Plan was done in 2015 when we added the option of harvesting CLP as well as harvesting for navigation, among other changes. This year's plan was delayed one year, with DNR approval, in order to complete a lake-wide point intercept aquatic plant survey to aid in developing this plan.

Upon approval by you, the plan will then guide BLPRD and Wisconsin DNR in aquatic plant management for Balsam Lake over the next five years, from 2022 through 2026. Residents attending the BLPRD annual meeting on Saturday, July 17, 2021, at Unity School Auditorium, will vote to accept the plan.

The APM Committee expressed a variety of concerns reflected in the objectives for plan development and the goals for aquatic plant management in the plan. Management concerns include: maintaining navigation through areas of dense aquatic plant growth, curly leaf pondweed impacts, managing aquatic plants with harvesting, prevention of aquatic invasive species, education for plant identification and water quality.

Among the changes to our CLP Management Plan, was refining the decision process whether to spray herbicides or harvest the CLP beds in East Balsam. After reviewing previous years' results and the bed size reduction that has occurred, a few of the recommended change are:

Bed size is 25 acres or greater, rake fullness of 3, and at least 50 percent of bed is CLP, spray is an option. If these requirements are not met, harvesting is then the primary plan for that year. Note: Harvesting in the smaller CLP Beds in East Balsam occurs every year.

The biggest change or additions to the APM/AIS Plan is focused on the threat of aquatic invasive species being introduced to Balsam Lake. This is clearly the "danger at the door."

Eurasian water milfoil is present in many urban Twin Cities lakes; there is potential to transport plant fragments on boats and motors. Department of Natural Resource scientists have also found or verified Eurasian water milfoil in nearby Wisconsin counties of Burnett (Big Trade, Little Trade, Ham, Shallow, and Round lakes), Barron (Beaver Dam, Horseshoe, Sand, Kidney, Shallow, Duck, Lower Vermillion, Rice, and Echo lakes), and St. Croix (Bass Lake, Cedar Lake, Goose Pond, Little Falls Lake, Lake Mallalieu, Lake St. Croix, the New Richmond Flowage, and Perch Lake). In Polk County, EWM is found in Cedar, North Twin, South Twin, Pike Lake, Long Trade, Horseshoe and Pike Lakes and the Indianhead Flowage.

Zebra mussels. Although not an aquatic plant, invasive Asian mussels are also a threat to Balsam Lake. Zebra mussels were discovered in nearby Deer Lake in 2016 and have since spread throughout that lake. Residents reported finding zebra mussels covering the bottom of boats, motors, docks, and along the shoreline in the fall of 2020.

Aquatic invasive species monitoring. Endangered Resource Services monitors Balsam Lake boat landings monthly for the presence of Eurasian water milfoil and other invasive species, from June to October. Surveys are conducted at four public landings, two undeveloped public landings, and at the private Sunnyside Marina landing as shown in the figure at the right. The APM/AIS Committee recommends adding plate samplers at these landings with monitoring by Endangered Resource Services for zebra mussels along with the monthly public landing monitoring. In addition, we are recommending adding a "meandering survey" at least two times during the summer, conducting spot checks around the lake for Eurasian water milfoil and other invasives.

It is very important that we all educate ourselves and work together to protect our lake from these threats. -Rod Preble The threat is real, we need to step up our game. •

* Special thanks to all who participated in our three Zoom meetings, promised to be an hour long, but sometimes lasting two hours or more. Thank you for your valuable time. Lake resident members: Walter Coombe, Doug Fuller, Terry Nigon, Tom Vannelli, and Jack Weix. Commissioner members: Tom Kelly, Bill Mork, Gary Schneider, Dale Ulbrich, Andy Wilhoit and Rod Preble. DNR Advisor: Alex Smith. Plan writing and facilitation prepared by: Cheryl Clemens, Harmony Environmental. Support data: Matt Berg, Endangered Resource Services, aquatic plant surveys and mapping.



Zebra mussels, above, attach to hard surfaces. Below: Plate samplers can help detect where zebra mussels are living in the lake.





Boat landing AIS inspection locations.

East Balsam CLP/ Harvesting Update

This year the Ice went out on Balsam Lake on March 30th, tying the 2016 Ice-Out date.

On May 1st of this year, Matt Berg, Research Biologist, Endangered Resource Services, completed this year's Curly Leaf Pondweed Pretreatment Survey. Water temp at the time of the survey was 52 degrees. Most CLP was less than 12 inches tall. Plants were fairly patchy throughout most of the proposed treatment areas.

This year's pretreatment survey matches up pretty well with the turion work from last fall. Rake Fullness in all the East Balsam beds was down overall:

- Visual CLP: was found at 81 Points compared to 94 Points in 2020.
- Rake Fullness 1: was found at 52 Points compared to 64 Points in 2020.
- Rake Fullness 2: was up slightly being found at 31 Points compared to 27 in 2020.
- Rake Fullness 3: (highest in density) was found at 0 Points compared to 3 Points in 2020.

I think we can all agree that this year's survey results are much better than expected considering such an early ice-out date and extended growing period.

In Bed 13, while being larger than last year and measuring 18 acres, the CLP is very sparse and wide spread. Lessons learned from past treatments, and the density and rake fullness, make spraying this bed a poor option this year. Therefore, the decision has been made to not spray Bed 13 or any of the beds in East Balsam. So instead, harvesting is the plan.

In 2017, the last year any significant spraying was done in East Balsam, approximately 55 acres were treated; Bed 13 being 40 acres of the total acreage.

In April of this year, while not necessary, but as a courtesy, an agreement was reached with the Georgetown Township Board, allowing the BLPRD use of the East Balsam landing for harvesting operations. The use of this landing will significantly reduce travel time when harvesting East Balsam. It will however, close the landing to all other activities for short periods of time, one or two days at a time, two or three times a season. Please be understanding and bear with us.

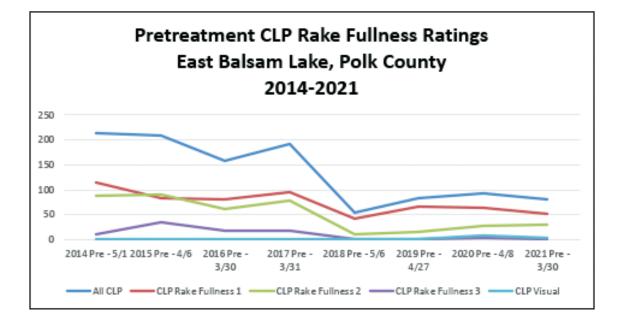
For 2021 our Harvesting plan will be the same as previous years.

- Focus early harvesting to target CLP beds in West Basin and East Balsam (June).
- Harvest navigation lanes as allowed by permit, approx. 7 acres (late June Sept.).
- Harvest all CLP beds "second crop" in both East Balsam and West Basin (Aug. Sept.). •

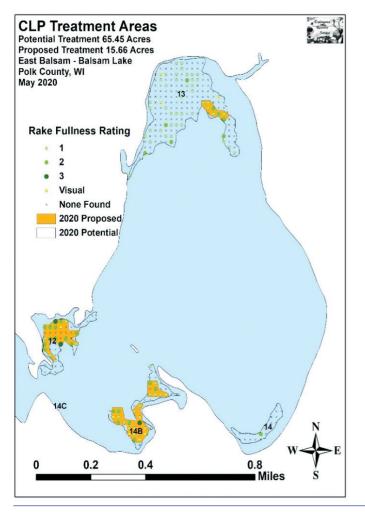
Rod Preble

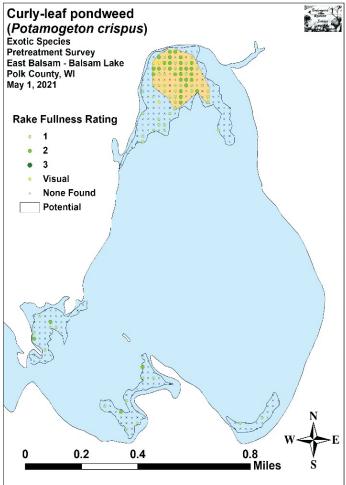


Curly leaf pondweed, turion, Potamogeton crispus. The plant typically flowers, fruits, and produces turions in June before dying back in mid-summer. Turions fall into the lake sediment and can germinate into new plants.



The chart shows the change in CLP rake fullness and visual in all the Beds in East Balsam over time. See page 6 for treatment area maps.





The maps compare the May 2020 CLP Treatment Area Survey and the May 2021 Survey.

BLPRD 2021 ANNUAL MEETING

To vote at annual meetings of the lake district, a voter must be a U.S. citizen over 18 years of age who is either:

- 1. An elector (a qualified voter who resides in the District);
- 2. A person who owns title to real property even if that person's name does not appear on the tax roll (e.g. spouse);
- 3. A person who is the official representative, officer or employee authorized to vote on behalf of a trust, foundation, corporation, association or other organization owning real property in the

If a person is not named on the tax roll it is up to that person to provide evidence to the District that he/she is owner of property or a designated representative of an organizational property owner. Evidence may be in the form of

- a copy of a deed indicating ownership, or
- a letter on the stationery of an organization owning property which clearly authorizes the person to vote on behalf of that organization.

Each qualified voter is entitled to cast one vote at the annual meeting. Ownership of more than one parcel of real estate within the District does not entitle the owner to more than one vote. Commissioners appointed by the county or town/village/city are eligible to vote at the annual meeting only if they qualify as lake district property owners or electors. No absentee ballots or proxies are permitted.

*Corporations, governmental bodies, trusts and other organizational owners are treated as single owners with one vote. When a property is recorded in a trust, corporation, association or other organization, the members of that organization must designate an official representative to vote on their behalf. Trust members who reside in the District maintain their voting eligibility by virtue of being an elector at an annual meeting. Trust members who reside outside the District are not electors and so must designate their representative.



Public Notice

BALSAM LAKE PROTECTION AND REHABILITATION DISTRICT

45th ANNUAL MEETING will be held on July 17, 2021, at 8:30 a.m.
Performing Arts Center, Unity Schools
1908 150th Street, Balsam Lake, WI.

The annual budget will be discussed and adopted by a vote of the Electors in attendance

The Electors will vote by secret ballot to fill two commissioner positions.

The second alum treatment of the East Balsam basin and the related \$385,532.00 loan with principal and interest to be repaid by an un-repealable tax levy of the District's members and DNR grant will be presented to the Electors in attendance for their vote by secret ballot.

Agenda

- 1. CALL TO ORDER
- 2. COMMISSIONERS AND GUESTS PRESENT
- 3. APPROVE AGENDA
- 4. APPROVE MINUTES OF JULY 18, 2020 ANNUAL MEETING
- 5. REPORTS
 - Opening Comments Tom Kelly
 - East Balsam 2022 Alum Treatment Andy Wilhoit and John Holz with HAB Aquatics
 - Water Safety Patrol Rod Preble
 - Aquatic Plant Management/Aquatic Invasive Species Rod Preble
 - Harvesting Curly Leaf Pondweed and Navigation Rod Preble
 - Clean Boats Clean Waters Bill Mork
 - Healthy Lakes Tom Kelly
- 6. TREASURER REPORT
 - 2020 Annual Report and 2021 YTD / 2022 Budget Gary Schneider
- 7. Registered commissioner candidates eligible for 2021 election vote for two
 - Dale Ulbrich
 - Andy Wilhoit
- 8. OLD BUSINESS
 - Long Range Lake Management Plan Update Dale Ulbrich
- 9. ELECTION RESULTS
- 10. NEW BUSINESS
- 11. ADJOURN

Voter registration

At any annual meeting or special meeting of the lake district where voting will take place, registration is required. The voter registration list is acquired from the Polk County Treasurer and the county real estate tax rolls.

Election rules are specified by Wis. Stat. §33.01 (9) (ar), §33.30 (3) and §33.30 (5).

Meeting notices

Notices of the meeting and agenda are posted several days before the meeting at the following locations:

Village of Balsam Lake 404 Main St Balsam Lake, WI

Jonzy Market 1043 185th Ave Balsam Lake, WI

Balsam Lake Post Office 308 Pearl St Balsam Lake, WI

BALSAM LAKE PROTECTION AND REHABILITA	TION DISTRICT:	BUDGET OVER	VIEW 2020-2022 Revised 2021	Actual April	Proposed
	Dec 2020	Budget	Budget	YTD 2021	2022 Budget
REVENUE WATER PATROL EXPENSE REIMBURSEMENT				2,775	
TAX APPROPRIATION	161,938	254,550	254,550	149,558	209,650
INTEREST CHECKING/CD/SAV	1,633	800	800	666	1,800
GRANTS AIS 2019-20	8,175	28,100	28,100	0.005	
STATE GRANTS GRANT CBCW	16,000	16,000	16,000	2,905 16,000	16,000
EBWQ/ALUM 2020 & 2022	218,750	-	-	10,000	206,500
GRANT HEALTHY LAKES 101		1,000	1,000		1,000
GRANTS TOTAL LOTTERY CREDIT	242,925	45,100 1,500	45,100 1,500	18,905	223,500 1,500
BOAT PATROL (DNR/BLHOA)	_	1,500	9,600		9,900
TOTAL REVENUE	406,496	301,950	311,550	171,904	446,350
LOAN PROCEEDS	364,000	,	•	,	385,532
TRANSFER FROM 2021					52,678
Total Funding Sources	770,496	301,950	311,550	171,904	884,560
COST OF OPERATIONS / APPROPRIATIONS BOARD - ADMINISTRATION					
Annual meeting expense	-	2,000	2,000		2,000
Administrative support	645	900	900	413	900
Operations equipment	- 69	100 100	100 100		100 100
Office supplies Safety deposit box	-	-	-	_	50
Software	608	480	480	160	500
TOTAL BOARD ADMINISTRATION	1,321	3,580	3,580	573	3,650
COMMISSIONER EXPENSES					
Meetings	2,500	8,000	8,000		7,000
Mileage Reimbursed Expenses	821 33	3,600	3,600		3,000 100
Annual meeting "Thank you"	439	400	400		500
Convention expenses	-	300	300		300
Commissioner Project activity expense	1,038	750	750	-	850
TOTAL COMMISSIONER EXPENSES BANK SERVICE CHARGES	4,830 12	13,050	13,050	- 5	11,750
DUES/SCHOLARSHIP	12	1,000	1,000	5	1,000
POSTAGE	1,070	1,100	1,100		1,200
PRINTING	7,528	10,000	10,000	450	8,500
RENT	1,800	1,800	1,800	450	1,800
TOTAL ADMINISTRATION EXPENSES AQUATIC PLANT MANAGEMENT	10,410	13,900	13,900	455	12,500
Permits	615	1,500	1,500	308	1,500
Herbicide Contractor	17,924	37,400	37,400	000	37,400
APM Plan & Pl survey	9,275	14,575	14,575		8,400
Water Quality Study HARVESTING OPERATIONS	5,035	5,500 7,500	5,500 7,500		7,500
TOTAL AQUATIC PLANT MANAGEMENT	32,849	66,475	66,475	308	54,800
CLEAN BOATS CLEAN WATERS	42,918	48,150	48,150	89	48,150
WATER RUNOFF PROGRAM	-	5,000	5,000	45	2,000
WATER QUALITY PROJECTS	270	5,000	5,000		2,000
ALUM CONSULTING/MONITORING HEALTHY LAKES 101	17,158 293	15,400	15,400	45	15,400 500
EBWQ 2020 & 2022 Alum Treatment	365,239			203	385,532
TOTAL WATER QUALITY	425,878	73,550	73,550	382	453,582
Alum Loan Payment 2022 Treatment					200,000
Alum Loan Payment 2020 Treatment	200,000	82,000	82,000	40,376	82,000
Alum Loan Payment Interest 2020 Treatment BCPL Loan #0201642.02 & .03	17,866	2,995 18,500	2,995 18,500	18,418	2,050 21,386
INTEREST ON LOAN	3,683	1,100	1,100	3,573	642
TOTAL BCPL	221,549	104,595	104,595	62,367	306,078
LAKE MANAGEMENT SERVICES					
- Portable Toilets	3,070	4,000	4,000		4,000
- Signage - CONSERVANCY	_	-	-	_	1,000
State Grant Expense	-	-	-	225	
AIS Grant ACEI-102-12 Expense	-	-	-	158	
AIS Grant Writing VOBL DAM MAINTENANCE	_	_	_	968 2,800	2,800
LONG RANGE APM PLAN	-	-	-	1,980	2,000
LOG RANGE LAKE MANAGEMENT PLAN	- · · · -				1,000
EQUIPMENT MAINTENANCE & STORAGE WATER SAFETY PATROL	2,107	3,000	3,000 9,600	14 450	3,000 9,900
TOTAL LAKE MANAGEMENT SERVICES	5,177	7,000	9,600 16,600	6,145	23,700
IOTAL LANL INANAGENIEN I SERVICES	5,177	1,000	10,000	0,140	23,700

CONTRACT SERVICES					
ACCOUNTING	6,825	8,000	8,000	0.740	10,000
INSURANCE/BOND LEGAL	8,006 300	8,800 1.000	8,800 1.000	3,710 1.323	5,500 1,000
OTHER CONTRACT SERVICES	000	1,000	1,000	1,020	1,000
WEBSITE MAINTENANCE	674	1,000	1,000	450	1,000
TOTAL OTHER CONTACT SERVICES	15,804	19,800	19,800	5,483	18,500
TOTAL OPERATING COSTS	717,818	301,950	311,550	75,713	884,560
BALSAM LAKE PROTECTION FUND REVENUE	2020	2021			
Balance Forward	183,222	241,558			
Transferred from 2020 Operating Account	58,336	52,678			
TOTAL	241,558	294,236			
		Balance of			
	Year	Authorized			
LISTED CAPITAL & MAINTENANCE PROJ	Approved	Authorized as of 07/15/17	50 575		
RICE CREEK SEDIMENTATION	Approved 2006	Authorized as of 07/15/17 50,575	50,575 20,000		
RICE CREEK SEDIMENTATION AIS RAPID RESPONSE PLAN *DREDGING MACHINE	Approved 2006 2017 2015	Authorized as of 07/15/17	50,575 20,000 95,880		
RICE CREEK SEDIMENTATION AIS RAPID RESPONSE PLAN *DREDGING MACHINE PROPOSED INCREASE IN AIS RESPONSE PLAN	Approved 2006 2017	Authorized as of 07/15/17 50,575 20,000	20,000		
RICE CREEK SEDIMENTATION AIS RAPID RESPONSE PLAN *DREDGING MACHINE	Approved 2006 2017 2015	Authorized as of 07/15/17 50,575 20,000	20,000 95,880		
RICE CREEK SEDIMENTATION AIS RAPID RESPONSE PLAN *DREDGING MACHINE PROPOSED INCREASE IN AIS RESPONSE PLAN TOTAL	Approved 2006 2017 2015	Authorized as of 07/15/17 50,575 20,000 95,880	20,000 95,880 10,000	2022	
RICE CREEK SEDIMENTATION AIS RAPID RESPONSE PLAN *DREDGING MACHINE PROPOSED INCREASE IN AIS RESPONSE PLAN TOTAL HNB LOAN EBWQ ALUM 2022	Approved 2006 2017 2015 2022	Authorized as of 07/15/17 50,575 20,000 95,880 166,455 2020	20,000 95,880 10,000 176,455 2021	2022 185,532	
RICE CREEK SEDIMENTATION AIS RAPID RESPONSE PLAN *DREDGING MACHINE PROPOSED INCREASE IN AIS RESPONSE PLAN TOTAL HNB LOAN EBWQ ALUM 2022 HNB LOAN EBWQ ALUM 2020	Approved 2006 2017 2015 2022	Authorized as of 07/15/17 50,575 20,000 95,880	20,000 95,880 10,000 176,455		
RICE CREEK SEDIMENTATION AIS RAPID RESPONSE PLAN *DREDGING MACHINE PROPOSED INCREASE IN AIS RESPONSE PLAN TOTAL HNB LOAN EBWQ ALUM 2022 HNB LOAN EBWQ ALUM 2020 BCPL Loan #02016142.01	Approved 2006 2017 2015 2022 2019	Authorized as of 07/15/17 50,575 20,000 95,880 166,455 2020	20,000 95,880 10,000 176,455 2021		
RICE CREEK SEDIMENTATION AIS RAPID RESPONSE PLAN *DREDGING MACHINE PROPOSED INCREASE IN AIS RESPONSE PLAN TOTAL HNB LOAN EBWQ ALUM 2022 HNB LOAN EBWQ ALUM 2020 BCPL Loan #02016142.01 BCPL Loan #02016142.02	Approved 2006 2017 2015 2022 2019 - 11,292	Authorized as of 07/15/17 50,575 20,000 95,880 166,455 2020 164,000	20,000 95,880 10,000 176,455 2021 82,000		
RICE CREEK SEDIMENTATION AIS RAPID RESPONSE PLAN *DREDGING MACHINE PROPOSED INCREASE IN AIS RESPONSE PLAN TOTAL HNB LOAN EBWQ ALUM 2022 HNB LOAN EBWQ ALUM 2020 BCPL Loan #02016142.01	Approved 2006 2017 2015 2022 2019	Authorized as of 07/15/17 50,575 20,000 95,880 166,455 2020	20,000 95,880 10,000 176,455 2021 82,000		

Purple Loosestrife

Lythrum salicaria & Lythrum virgatum


Purple loosestrife is an attractive perennial plant from Europe and Asia—an invasive introduced to North America without the specialized insects and diseases that would keep it in check. It grows tall and fast and spreads rapidly, crowding out native plants that support our birds, pollinators, and wetland animals. As a result, recreational opportunities like hunting, trapping, fishing, bird watching and nature study decrease in wetlands.

Once established, the plant can be difficult to control. If you notice purple loosestrife around the lake, note the location and contact BLPRD Vice Chairman Bill Mork at 612-599-8678, or email: bmork1@aol.com.

Many plants resemble purple loosestrife. Use the information here to help you accurately identify it. •



A stand of purple loosestrife invades a native planting along the shore of a nearby lake. Purple loosestrife has been spotted in Town Bay.



BALSAM LAKE PROTECTION & REHABILITATION DISTRICT

ANNUAL MEETING MINUTES JULY 18, 2020, 8:30 AM **UNITY MIDDLE SCHOOL**

CALL TO ORDER

 Tom Kelly called the meeting to order at 8:50 AM. Meeting was held outside the Unity School

COMMISIONERS AND GUESTS PRESENT

- Tom Kelly, Rod Preble, Andy Wilhoit, Dave Mariani, Bill Mork, Gary Schneider, Dale Ulbrich, BLPRD Commissioners
- · Patty Kabus, recorder

APPROVE AGENDA

• Jan Kreminski motioned to approve the agenda, Ron Helm seconded, all approved, motion carried.

APPROVE MINUTES OF AUGUST 24, 2019 ANNUAL MEETING

 Ron Helm motioned to approve the 2019 annual meeting minutes with name spelling correction, Jan Kreminski seconded, all approved, motion

REPORTS

Opening Comments - Tom Kelly

- It's been a busy year with the Harvester and Alum project. CBCW was delayed but is now in progress.
- The Board is now looking at the long-range plan and what comes next
- Tom expressed appreciation for all the volunteers and employees working for the district.
- The board has made a change in how the accounting is done, to have a firm run monthly accounting and run monthly reports, as well as paying bills. This outsourcing now creates capacity for the treasurer position to help in projects.
- There will be a cost for the accounting firm of \$9,000.00 per year, an increase of about \$5,000.00 over last year.

TREASURER REPORT

2019 AND 2020 YTD / 2021 BUDGET - TOM KELLY

- Tom noted that the annual report was published in the Dockside
- Ray Sloss moved to accept the treasurers report, Ron Helms seconded Discussion:
- Tom reviewed the published 2019 annual report, 2020 YTD and the proposed budget for 2021.
- Question Jean Tilten asked if properties not on the lake are subject to the taxes, Tom replied that they are if they are in the District, which was established in the 1970's.
- The primary differences from last year's budget to the new budget, were the Aquatic Plant Management Plan and Survey that will be done next year, also East Balsam Water Quality monitoring, and the increase in the accounting budget.
- Ray Sloss asked about the discrepancy from last year, Tom replied it was due to uncashed commissioner checks which have now been cashed.
- Dale is looking into the Rice Creek Sediment situation
 - ° Jan Kreminski noted that any sedimentation pond requires regular cleaning. Dale noted that is what he is looking at for Rice Creek, to determine when and if it needs to be done.
 - ° The basin is about a mile up from the end of Little Balsam.

- We are not looking at dredging at this time. This was approved several years ago but is not currently in the plan
- Ray Sloss had motioned to accept the Treasurer's report (in advance of the actual report). Ron Helm had approved (in advance), all approved, motion carried

REGISTERED COMMISSIONER CANDIDATES ELIGIBLE FOR 2020 ELECTION - VOTE FOR TWO

- Rod Preble

WATER QUALITY

East Balsam Alum Project - Andy Wilhoit

- Thanks to Ray Sloss, as well as others who came before to start the alum process. Also, thanks go to the citizens committee members who helped with the project.
- The Alum Project started July 15th.
- 164,000 gallons of aluminum sulfate were placed into the lake, across 300 acres out of the 600 acre East Balsam Basin.
- The project took 6 days, and they brought in 6-8 truck loads per day.
- Monitoring will be done by Bill James from Stout University. They will come about 11 times this year and reports provided.
- It's only been a month, and feedback has been positive so far with the lack of blue green algae.
- Question by Ray Sloss: We are required to go for 3 bids, did we not do that? Per Andy, we did go for bids but only got one response. We do have a second company that we will reach out to for next time.
- Question by Jan Kreminski–Can you visually see a difference? Andy go take a look, it looks much better. Bill – you can see 4 feet down and there is little or no algae.
- Jan Kreminski asked what area was treated. Andy any area 10 feet deep and deeper in the basin was treated.
- Tom noted that next year, we will come back for another funding vote for the second treatment, and every other year for 9 years. Next year's vote is dependent on the successful results of this year's treatment.
- Ron Helms Asked if the results can be published in the Dockside. Tom said yes, it can.
- Vern Tilten asked if there is anything that we can do to save the island in East Balsam, since there are only 2 trees left on the island. Tom noted this is the first time it's been mentioned and said we can see what can be
- Vern said the dirt was moved and blocked the east end of the island when someone thought they could build on it.

Healthy Lakes 101 - Tom Kelly

- Tom noted the Healthy Lakes program has received a 2 year extension on projects. Tom explained how the project works.
- Question by Vern Tilten who does the actual work? Tom the homeowner can do the planting or can contract it out.

AQUATIC INVASIVE SPECIES

Aquatic Plant Management - Harvesting / CLP / AIS / Recreation / **Navigation - Rod Preble**

- Most areas are now in 1-2 (on a graph lower is better) which is pretty
- We have spent 14 days harvesting so far.
- Tonnage is way down, and turien counts are also down.
- They did spray this year in areas that are hard to get.
- On track for the budget.

BLPRD 2020 ANNUAL MEETING MINUTES, CONTINUED

- · Next focus is navigation.
- 6 Harvester operators currently.
- Wanda Erickson asked if people should email the board if they want navigation harvesting, Rod said the new person at the DNR did not approve the permit for the area in which she lives. Hopefully next year we will have better luck getting it approved. Rod will give the numbers to Wanda so she can try reaching out to the DNR as well.
- Ray Sloss asked what areas did we spray in East Balsam. Rod said beds 12-13 and the south end, 16 acres total. Ray asked how much we invested, Rod and Tom said we invested 17,542.00. Ray commented that he feels we should hit these areas very hard to beat it. Rod explained that Matt Berg recommends the areas we should do, and we are limited to spraying in only those areas. So we are spraying based on the biologist's recommendation, and this is based on objective data.

Clean Boats Clean Waters - Bill Mork

- We got off to a late start this year due to Covid-19. They allowed us to start June first. We are fully staffed and did beef up on staff this year. Bill noted the scheduled hours for this year – they have been reduced from prior years.
- We are doing everything we can to keep the budget under control.
- A new volunteer donation box was put in at Town Bay, we are hoping to put them in at the other landings in the future.
- Jan Kreminski asked if there is a suggested donation, Tom noted the donations go directly to the village that maintains the launches. The BLPRD does not get the money nor do they maintain the landings.
- Ron Helm asked if we could charge tournament entrants a fee for registration. Bill noted the voluntary box is a start but we hope to do more
- Ray Sloss noted Bill's efforts are valuable for keeping invasive species out of the lake, especially zebra mussels.
- Tom asked Bill to investigate charging for tournament registrations. Bill will do that. Another possibility is to get a share of the purse.
- Jan Kreminski asked if sheriff's monitor the landings. Tom noted they do not. The DNR does do one check per year. That is why we have our own Lake Biologist, Matt Berg do this for us more often.
- Bill noted that if anyone sees purple loosestrife, they should contact the Board. Also, if anyone sees any zebra mussels, they should contact the Board. These are very invasive and are the main battles we are fighting to keep out of the lake.

10) OLD BUSINESS

Long Range Lake Management Plan Update - Tom Kelly

- Last year, we did an amendment to the long range plan for the Alum Project.
- The DNR says the long-range management plan now is only needed every 10 years, so 2022 will likely be the year it is upgraded (at the soonest).

11) ELECTION RESULTS

Mork-14. Preble-14. both Mork and Preble were re-elected.

12) NEW BUSINESS

• David Kerr - Question on public safety — a Boat patrol drove within 50 feet of the shore where someone was fishing, and a jet ski went between them. The Jet Skis are really causing issues. Is there anything we can do? Tom noted that currently, the Homeowners Association pays for that. Tom suggested anyone who has a concern, write a letter. Ron Helms noted he talked to the game warden, who said they really can't enforce and don't write tickets. Tom acknowledged that we do have an issue with enforcement. Tom said we could begin discussions with those in charge of enforcement.

- There is a Milltown ordinance that does not allow wakes 400 feet from shore.
- Ray Sloss noted the lake district is responsible for water quality. Enforcement falls under a different organization. Jan Kreminski noted we are expressing to people who represent the city and the county, who may be able to help with enforcement or at least to get the word out.

13) ADJOURN

• Jan Kreminski motioned to adjourn, David Kerr seconded, all approved, motion carried. Meeting Adjourned at 10:00 AM.



Balsam Lake Protection & Rehabilitation District P.O. Box 202 Balsam Lake, WI 54810

PRSRT STD U.S. POSTAGE AM LAKE, WI 54810 PERMIT NO. 202

ANNUAL MEETING NOTICE ENCLOSED

Early Ice Out: CBCW Underway May 7

This year the Clean Boats and Clean Waters (CBCW) program got off to an early start on Friday, May 7, the day before the fishing opener. We are fully staffed with a seasoned crew, again under the guidance of Terry Morton. The hours for monitoring the boat landings are as follows:

Town Bay and the 46 Store

6 a.m. to 6 p.m. every day except Tuesday, which is a day off

East Balsam

Wednesday to Friday 6 a.m. to 10 a.m. Saturday and Sunday 6 a.m. to 2 p.m. Monday and Tuesday off

Little Balsam

Wednesday to Friday 6 a.m. to 10 a.m. Saturday 6 a.m. to 2 p.m. Sunday 6 a.m. to 10 a.m. Monday and Tuesday off



Terry Morton with a boater at Town Bay landing.

We continue to stress the importance of keeping all trailers and boats clear of anything that can transport invasive species such as Eurasian water milfoil and zebra mussels. This includes checking with the boat owners to make sure all live wells are properly drained and inspected as well. New this year is a handout identifying these species as well as others. Speaking of invasive species, this year we will be seeking a permit to spray for purple loosestrife, which has been spotted in Town Bay. •



Clean, Drain, Dry... every water body, every time. Before launching and before leaving the water access:

CLEAN off visible aquatic plants, animals and mud from boat, trailer and all equipment.

DRAIN motor, bilge, live well and any other watercontaining devices.

DRY everything for at least five days before reuse or disinfect.

NEVER MOVE fish or bait from one body of water to another.

stopaquatichitchhikers.org